KIEWIT DUFFERIN MIDTOWN PARTNERSHIP HIGHWAY 417 FROM ISLAND PARK DRIVE TO KENT STREET MTO CONTRACT NO. GC 2020-4075



NOTICE OF CONSTRUCTION

<u>HIGHWAY 417 FULL CLOSURE – BRONSON AVENUE BRIDGE REPLACEMENT</u>

Closure of Highway 417 eastbound and westbound lanes, Carling Ave. eastbound on-ramp, Parkdale Ave. eastbound on-ramp, O'Connor westbound on-ramp, Lyon St. N westbound on-ramp (remain closed), Bronson Ave. westbound on-ramp.

Distribution Date: June 22, 2023

Kiewit Dufferin Midtown Partnership (KDMP) has been retained by the Ontario Ministry of Transportation to replace the Bronson Avenue bridge on Highway 417 / Ottawa Queensway. To facilitate this work, KDMP will be required to implement traffic control staging on Highway 417 and City streets. It is KDMP's intent to keep an open and upfront communication channel with all residents and affected agencies. To that end, please see the below information providing further details regarding road closures and the affected area.

WHEN: Highway 417 eastbound and westbound lanes - (Full Closure to all vehicular traffic – Follow Detour (Figure 1)):

Anticipated Start Date: Thursday July 13, 2023 @ 8:00PM Anticipated End Date: Monday July 17, 2023 @ 6:00AM

Highway 417 eastbound on-ramps (Full Closure to all vehicular traffic – Follow Detour (Figure 1)):

- Carling Ave on-ramp
- Parkdale Ave on-ramp

Anticipated Start Date: Thursday July 13, 2023 @ 8:00PM Anticipated End Date: Monday July 17, 2023 @ 6:00AM

Highway 417 westbound on-ramps (Full Closure to all vehicular traffic – Follow Detour (Figure 1)):

- O'Connor Street on-ramp
- Lyon Street North on-ramp (already closed)
- Bronson Ave on-ramp

Anticipated Start Date: Thursday July 13, 2023 @ 8:00PM Anticipated End Date: Monday July 17, 2023 @ 6:00AM

KIEWIT DUFFERIN MIDTOWN PARTNERSHIP HIGHWAY 417 FROM ISLAND PARK DRIVE TO KENT STREET MTO CONTRACT NO. GC 2020-4075



Bronson Ave. between Catherine and Chamberlain (Full Closure to all vehicular traffic including cycling and pedestrians – Follow Detour (Figure 2, Figure 3)):

Anticipated Start Date: Thursday July 6, 2023 @ 8:00PM Anticipated End Date: Thursday July 27, 2023 @ 6:00AM

WHY: To facilitate the access for construction including but not limited to, replacement of the existing

bridge on Highway 417 as well as repairs to the existing infrastructure and tie-in points.

WHERE: Construction Activities will be taking place in the following locations:

• Highway 417 eastbound lanes - Carling Ave to Kent Street

• Highway 417 westbound lanes - O'Connor Street to Rochester Street.

Bronson Avenue – Chamberlain Avenue to Catherine Street

CLOSURE DETOUR MAPS

All detour maps are available on the following pages.

CONTACT US

For any questions, please contact Robyn Gould, Morrison Hershfield Contract Administrator at (613)-809-5028 or by email at rgould@morrisonhershfield.com

Stay up to date on the project by visiting http://hwy417bridgereplacements.ca/

Terence Yang – Project Manager Kiewit Dufferin Midtown Partnership

Kiewit Dufferin Midtown Partnership



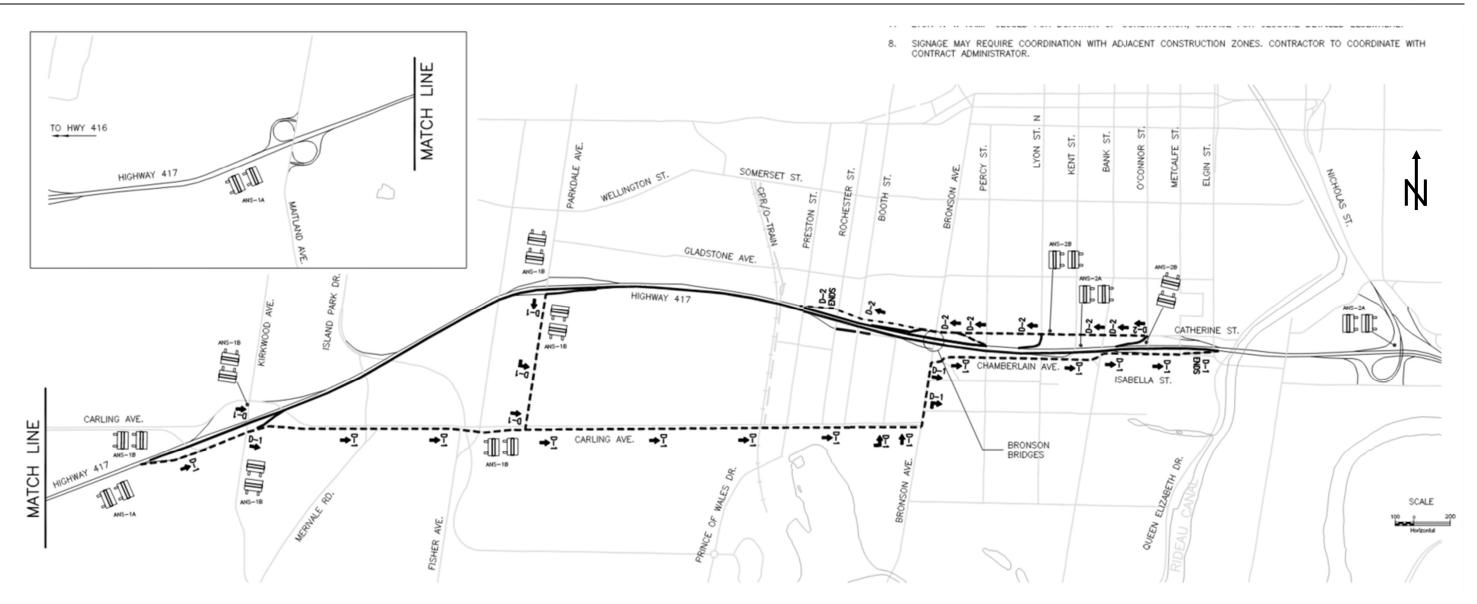


Figure 1 Highway 417 Eastbound and Westbound lanes Full Closure Detour Route



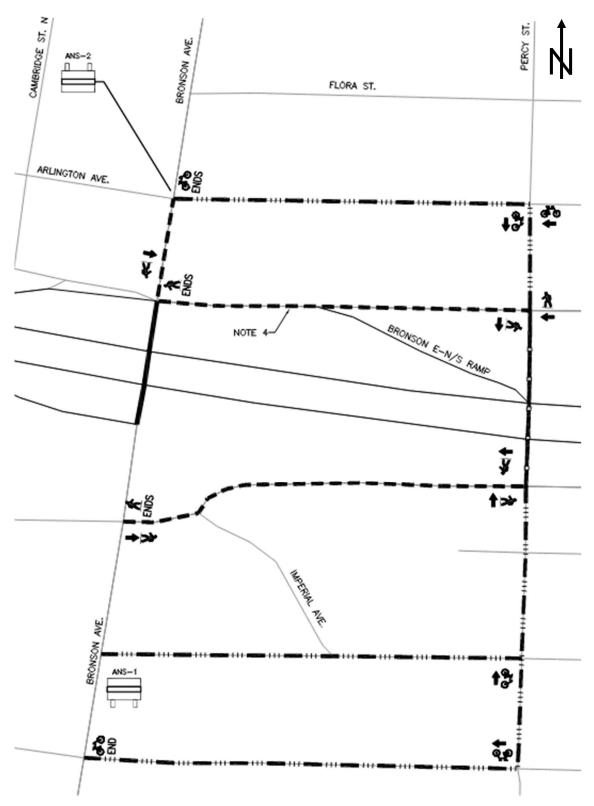


Figure 2 Bronson Ave. Closure between Catherine and Chamberlain Detour Route (Pedestrians/Cyclist)



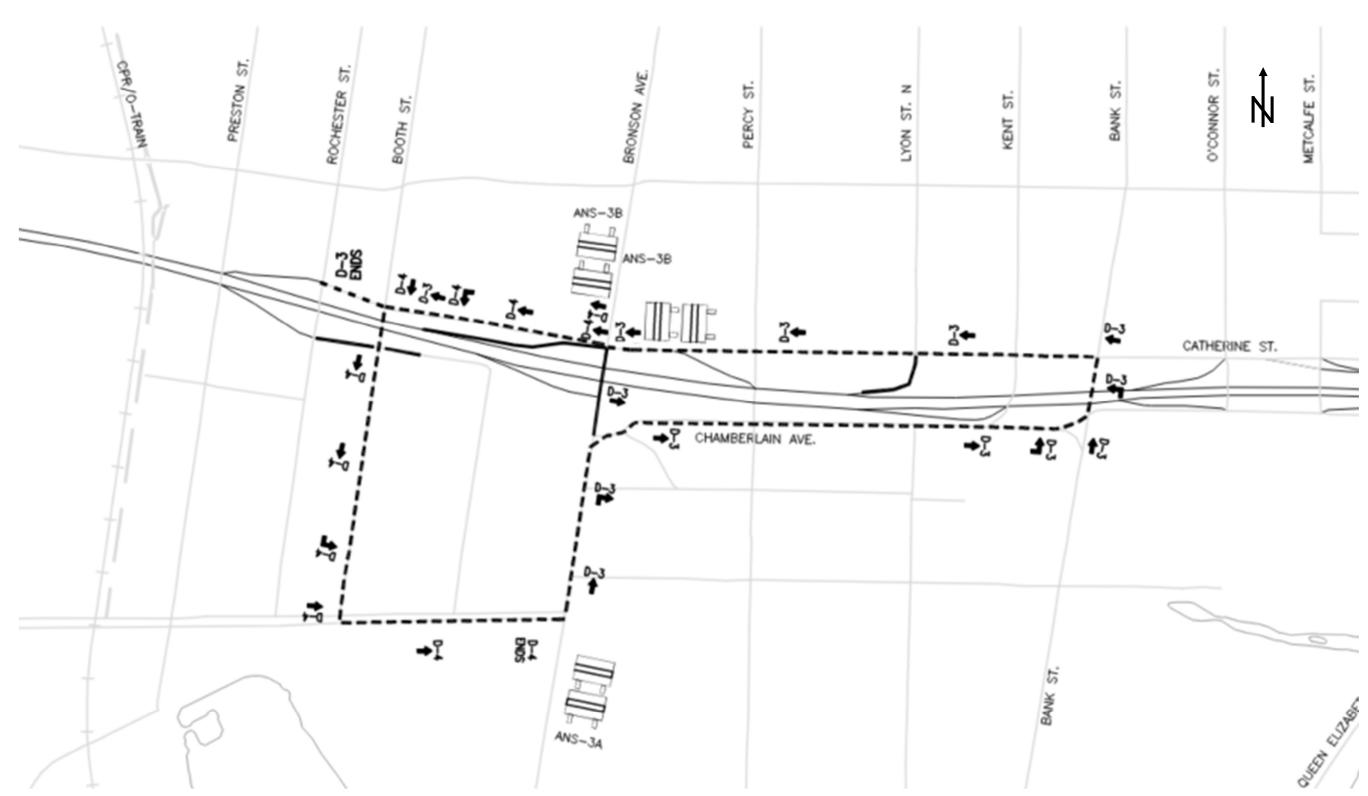


Figure 3 Bronson Ave. Closure between Catherine and Chamberlain Detour Route (Vehicles)